



# Aerial View Looking Northwest





## Aerial View Looking Southeast






### Aerial View of South Elevation





## View from Channel Looking North



S

Shimmick Construction Company Inc./ FCC Construccion S.A./ Impregilo S.p.A., a Joint Venture

## Daytime View from the POLB Administration Building





## Night View from the POLB Administration Building





Daytime View from the Back Channel West Shore, Looking South






## Night View from Back Channel West Shore, Looking South





View from Pico Ave. Looking Southwest







## Western Interchange (Port Access Undercrossing)





## Eastern Interchange





## High Level Approach Looking Northwest



S

Impregilo S.p.A., a Joint Venture

## Driver's Daytime Perspective







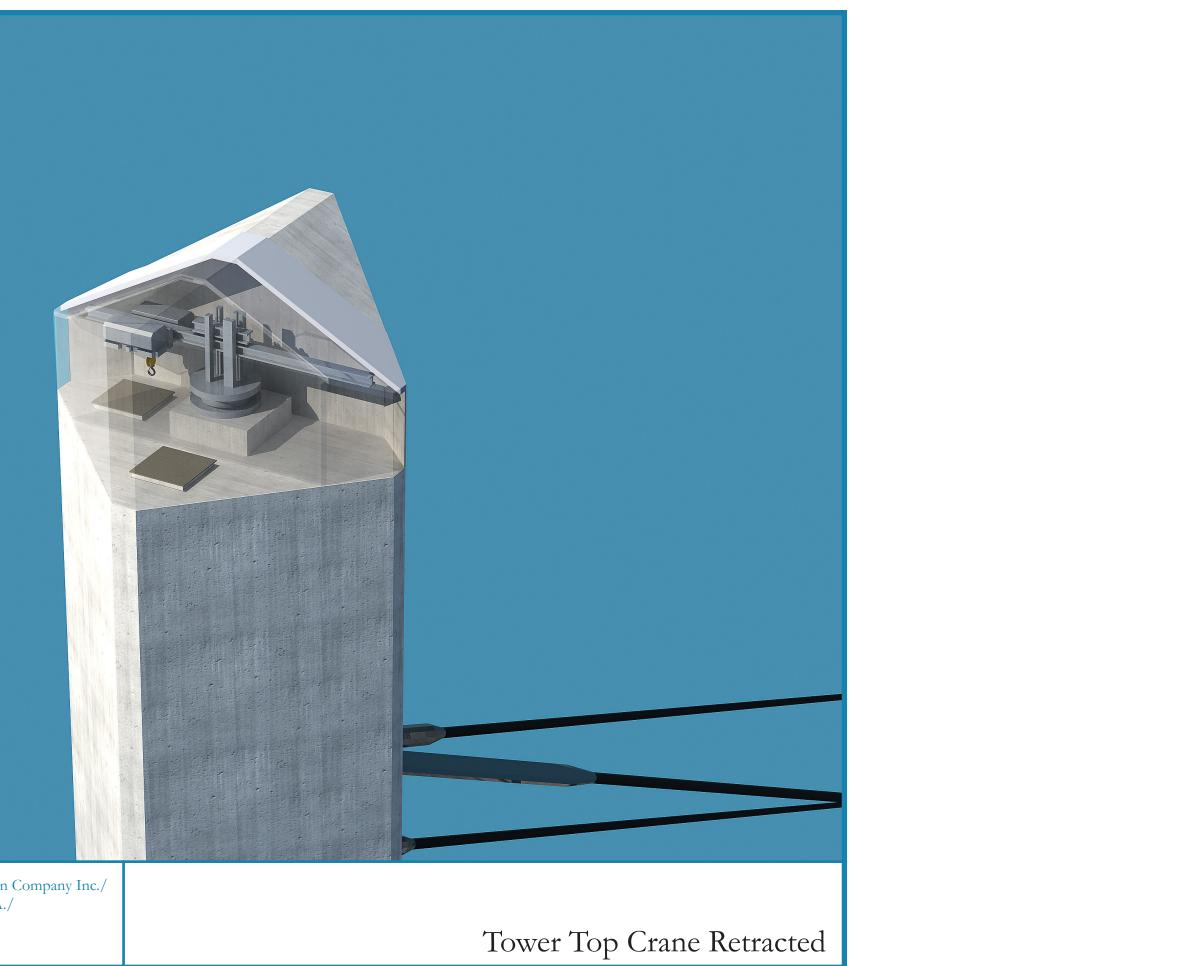


## Tower Top Elevation






Tower Study









Impregilo S.p.A., a Joint Venture

Tower Top Crane Deployed





Transition from Cable-Stayed Bridge to High Level Approach from Below

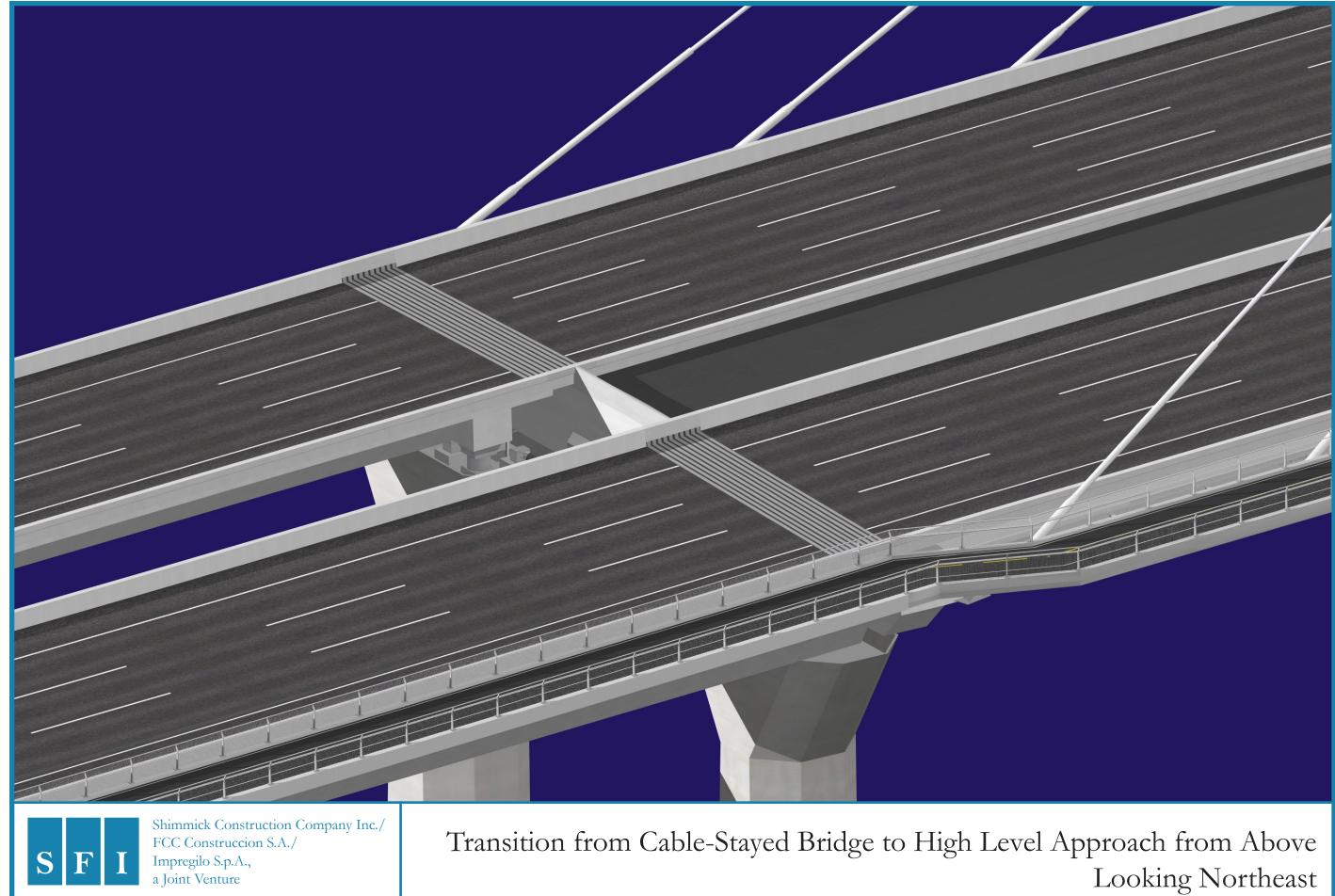
### Approach from Below Looking Northwest



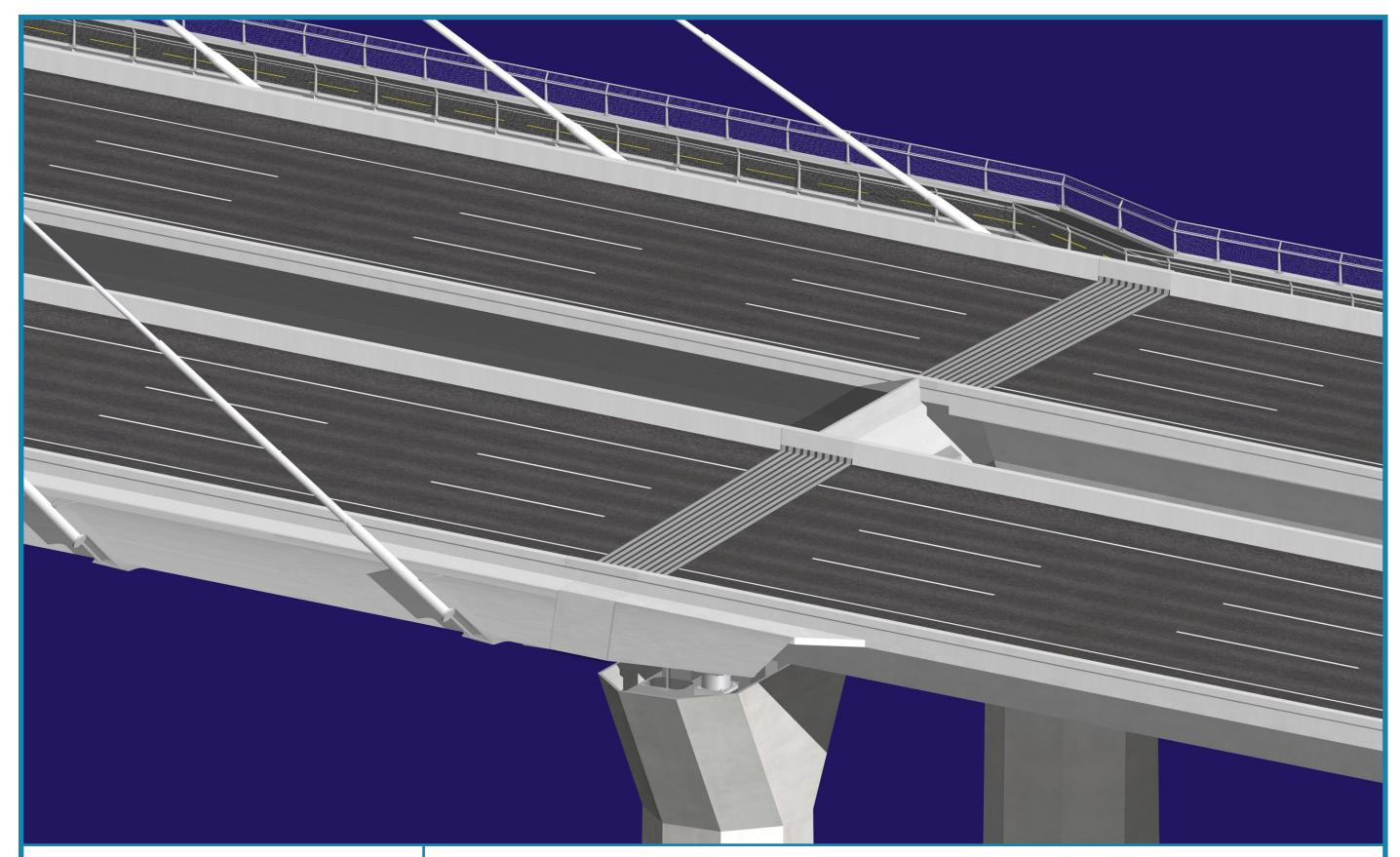


Transition from Cable-Stayed Bridge to High Level Approach from Below

### Approach from Below Looking Southwest









Transition from Cable-Stayed Bridge to High Level Approach from Above


### Approach from Above Looking Southwest



S

Shimmick Construction Company Inc./ FCC Construccion S.A./ Impregilo S.p.A., a Joint Venture

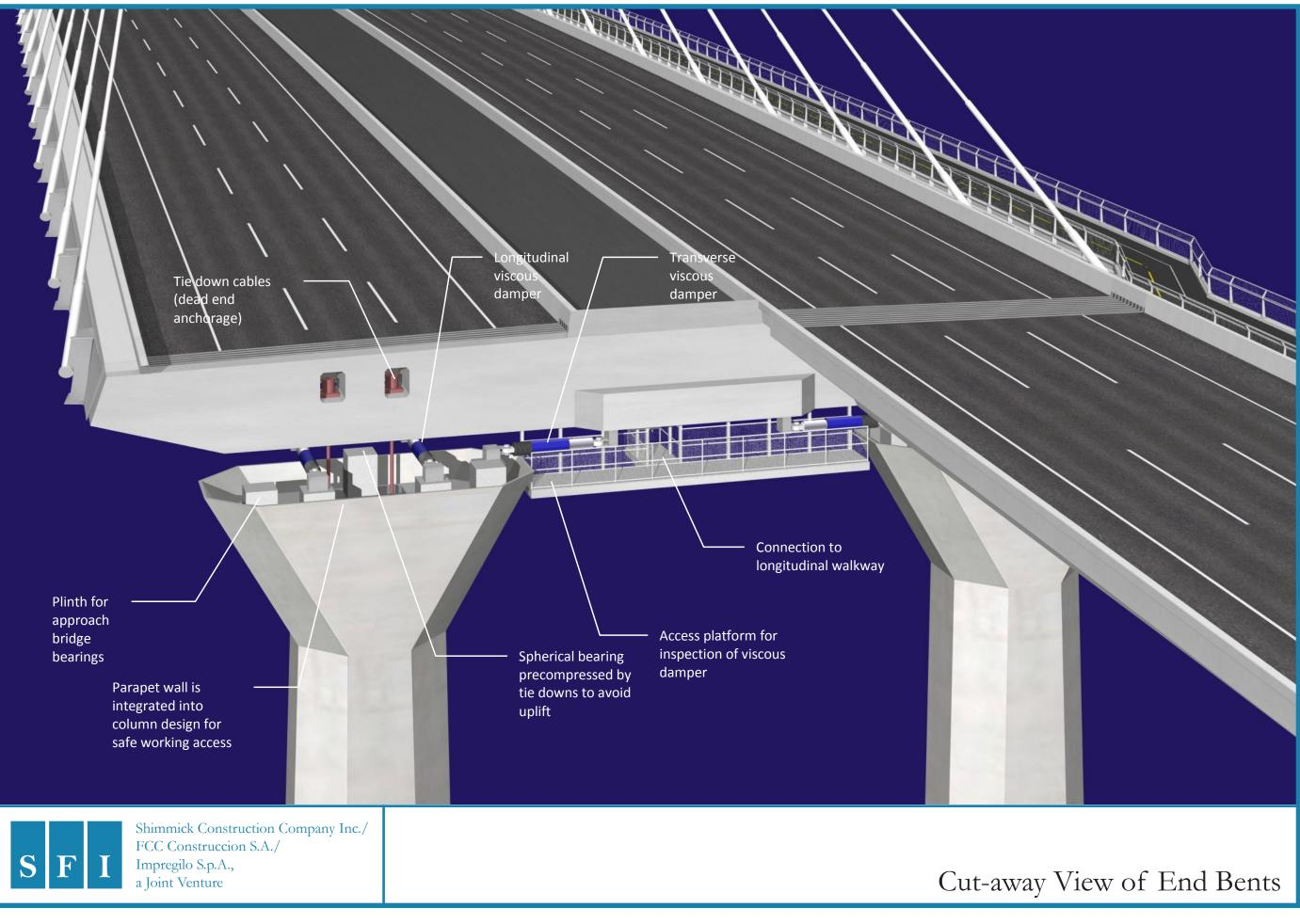
## Detail of End Bent Transition from Below Looking Southeast



S

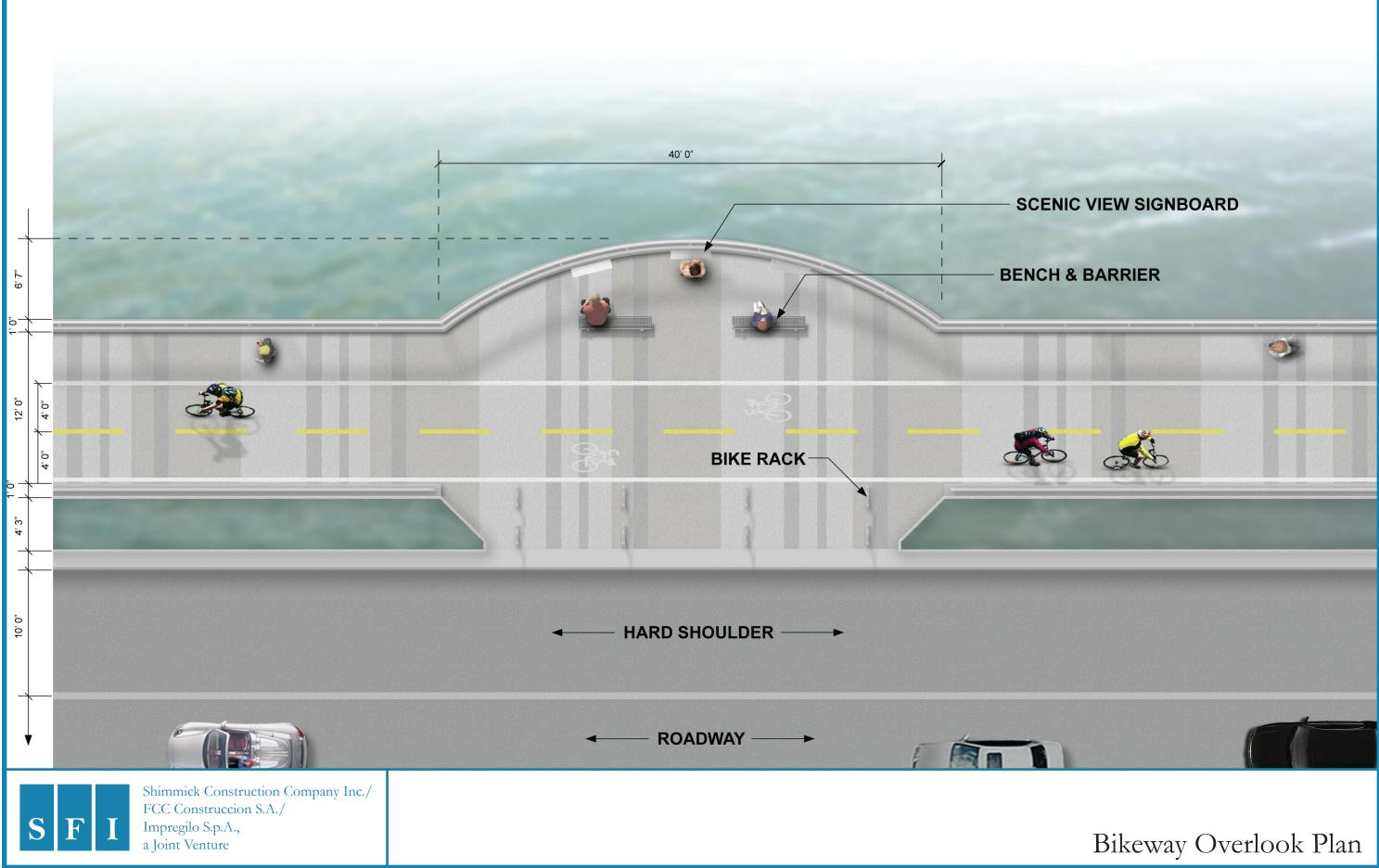
Shimmick Construction Company Inc./ FCC Construccion S.A./ Impregilo S.p.A., a Joint Venture

## Detail of End Bent Transition from Below Looking Northeast














Scenic Overlook on Main Span Bikeway





# Main Span Bikeway









Civil